

DATE: April 17, 2024

TO: Worcester Conservation Commission

FROM: Cesar L. Valiente, DPW and Parks - Capital Project Division

SUBJECT: Green Hill Golf Couse RDA Application for 06-05-2024 Meeting – Work of

Description

1. Purpose of Proposed Work:

a. DPW and Parks is proposing to perform initial minor work/renovation to the subdrains, to alleviate the surface flooding/standing water at the fairway of hole No.9. Scope of work is an attempt to capture the surface runoff from the adjacent hillside at the portion of the fairway that exhibits the perennial standing water.

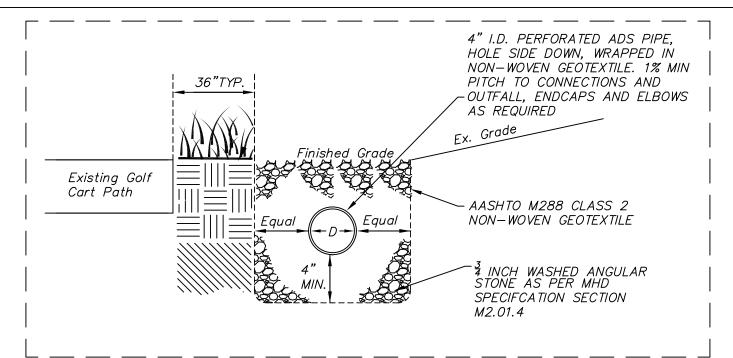
2. Scope of Proposed Work:

- a. Propose work is to install 100 LF for NEW subdrain to be parallel and 36" north of the existing sidewalk, using 4" perforated pipe surrounded in a silt sock and 3/4 stone to finished grade. We estimate the new trench cross section to be about 24" x 24" square. This new subdrain will be connected to an existing subdrain that traverses the fairway and is perpendicular to the existing sidewalk.
 - i. See Detail D-1A
- b. As a secondary measure to ensure the newly captured surface runoff is, we also propose to rebuild the entire length (+/- 150 LF) existing subdrain lateral of similar construction as the new proposed subdrain. The existing subdrain currently daylights approximately +/- 60 feet of the edge of Green Hill Pond.
 - i. See Detail D-1B

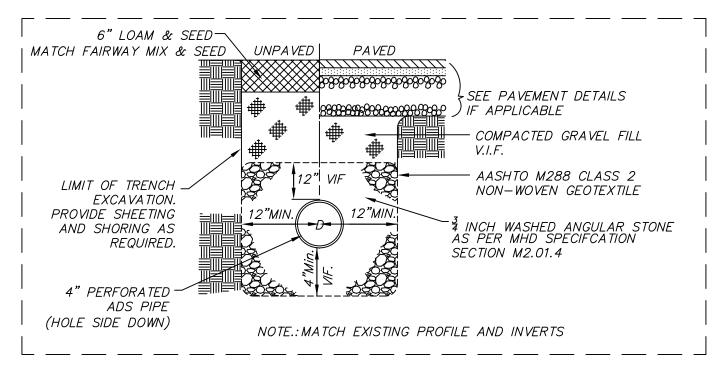
3. Schedule:

a. Proposed Work is scheduled (TBD) to be performed by DPW and Parks staff and estimate the work will require about 30 days to complete, subject to site conditions, weather, and available staffing. Sediment and erosion controls will be placed and maintained at existing subdrain where it daylights into Green Hill Pond.





Typical X-Section of Proposed New Subdrain NTS



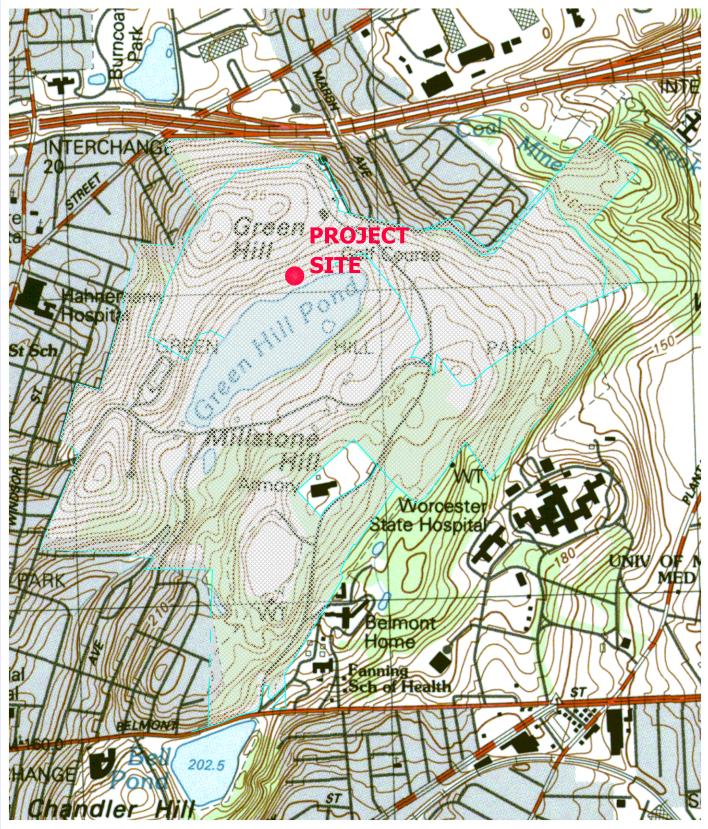
Typical X-Section of Proposed Renovated Ex. Subdrain NTS



Parks, Recreation & Cemetery Division Standard Details - Perforated Pipe Subdrain at GHP Golf Course

> Not to Scale ConCom RDA 05-06-2024

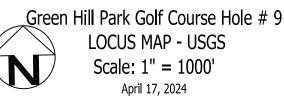
D-1



Note:

USGS Map "q177890 & 181890.tif" provided and downloaded from The of Commonwealth of Massachusetts Geographic Information System's website.





L.1



Green Hill Golf Course - Hole # 9 **Existing Conditions**

Parcels

March 14, 2024



1" = 40 ft

DATA SOURCES:

Basemap data: City of Worcester, MA Geographic Information System Original Data - Digitized at 1:480 scale (Data true resolution: 1 inch = 40

Updated Using Spring 2003 Photography at 1 inch = 100 feet Further Updates Using City of Worcester Information Property Details: City of Worcester, MA Assessing Division

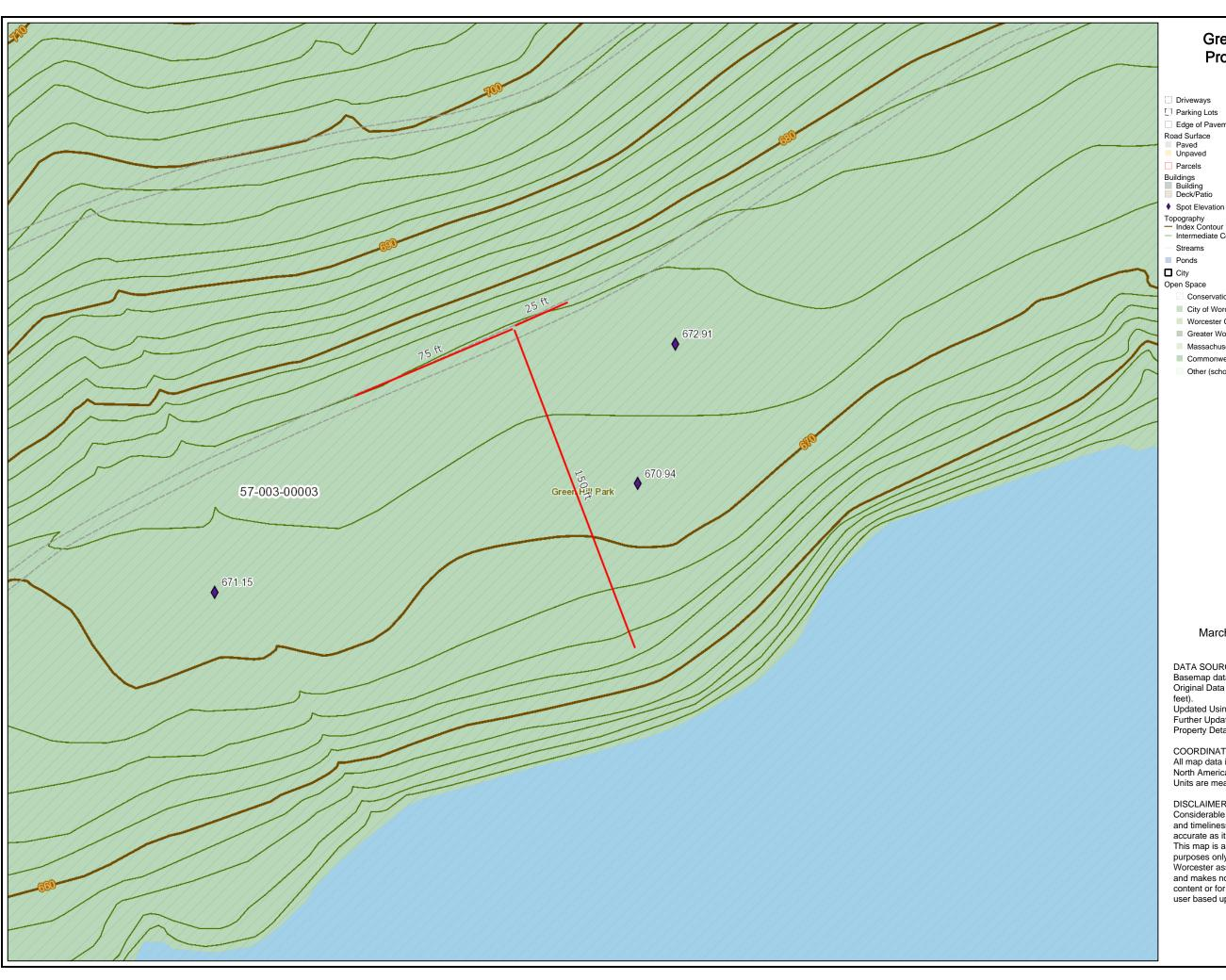
COORDINATE SYSTEM:
All map data is in the Massachusetts State Plane Coordinate system,
North American Datum of 1983, Massachusetts Mainland Zone (4151).
Units are measured in Feet. Vertical Datum NAVD88.

DISCLAIMER:

Considerable effort has been made to ensure the accuracy, correctness and timeliness of data presented; however, this information is only as accurate as its sources and may not reflect the most current information. This map is a graphical representation of information for tax administration purposes only and does not represent a professional survey. The City of Worcester assumes no liability for any errors, omissions or inaccuracies and makes no warranty, representation or guaranty of any kind as to the content or for any decisions made or actions taken or not taken by the user based upon any information provided on this map.



www.worcesterma.gov



Green Hill Golf Course - Hole # 9 **Proposed Subdrain Renovations** (countour plan)

Driveways

Parking Lots

Edge of Pavement

Topography

— Index Contour

Conservation Restriction

City of Worcester Parks

Worcester Conservation Commission

■ Greater Worcester Land Trust

Massachusetts Audubon Society

Commonwealth of Massachusetts Other (school, cemetery, private)

March 14, 2024



1" = 40 ft

DATA SOURCES:

Basemap data: City of Worcester, MA Geographic Information System Original Data - Digitized at 1:480 scale (Data true resolution: 1 inch = 40

Updated Using Spring 2003 Photography at 1 inch = 100 feet Further Updates Using City of Worcester Information Property Details: City of Worcester, MA Assessing Division

COORDINATE SYSTEM:

All map data is in the Massachusetts State Plane Coordinate system, North American Datum of 1983, Massachusetts Mainland Zone (4151). Units are measured in Feet. Vertical Datum NAVD88.

DISCLAIMER:

Considerable effort has been made to ensure the accuracy, correctness and timeliness of data presented; however, this information is only as accurate as its sources and may not reflect the most current information. This map is a graphical representation of information for tax administration purposes only and does not represent a professional survey. The City of Worcester assumes no liability for any errors, omissions or inaccuracies and makes no warranty, representation or guaranty of any kind as to the content or for any decisions made or actions taken or not taken by the user based upon any information provided on this map.



www.worcesterma.gov

Hydrants Parcels □ City PROPOSED 100 LF OF NEW 4" I.D. PERFORATED ADS PIPE, HOLE SIDE DOWN, WRAPPED IN NON-WOVEN GEOTEXTILE. 1% MIN PITCH TO CONNECTIONS AND OUTFALL, ENDCAPS AND ELBOWS AS REQUIRED APPROXIMATE LOCATION OF POINT OF TEE CONNECTION PROPOSED RENOVATION TO EX. SUBDRAIN PROFILE 4" I.D. PERFORATED ADS PIPE, HOLE SIDE DOWN, WITH $\frac{3}{4}$ " STONE, WRAPPED IN NON-WOVEN GEOTEXTILE. MATCH EXISTING PITCH. -APPROXIMATE LOCATION OF EXISTING OUTFALL

Green Hill Golf Course - Hole #9 **Proposed Subdrain Renovations**

March 14, 2024



1" = 40 ft

DATA SOURCES:

Basemap data: City of Worcester, MA Geographic Information System Original Data - Digitized at 1:480 scale (Data true resolution: 1 inch = 40

Updated Using Spring 2003 Photography at 1 inch = 100 feet Further Updates Using City of Worcester Information Property Details: City of Worcester, MA Assessing Division

COORDINATE SYSTEM:

All map data is in the Massachusetts State Plane Coordinate system, North American Datum of 1983, Massachusetts Mainland Zone (4151). Units are measured in Feet. Vertical Datum NAVD88.

Considerable effort has been made to ensure the accuracy, correctness and timeliness of data presented; however, this information is only as accurate as its sources and may not reflect the most current information. This map is a graphical representation of information for tax administration purposes only and does not represent a professional survey. The City of Worcester assumes no liability for any errors, omissions or inaccuracies and makes no warranty, representation or guaranty of any kind as to the content or for any decisions made or actions taken or not taken by the user based upon any information provided on this map.



www.worcesterma.gov